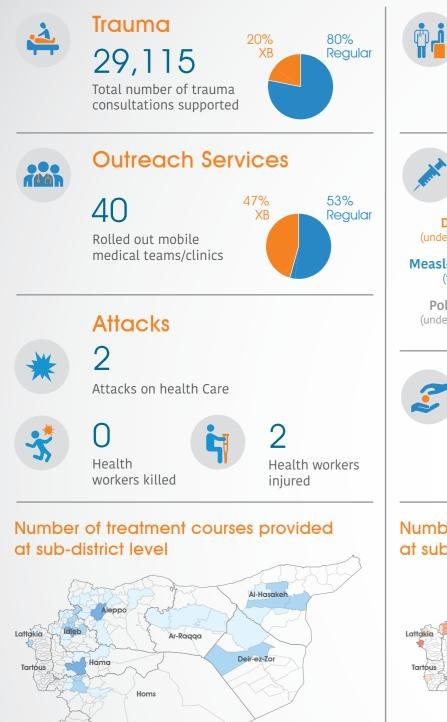
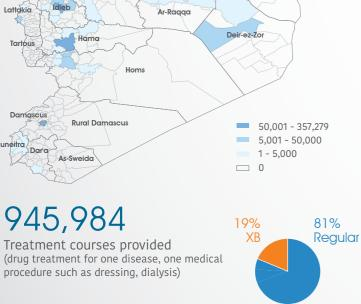
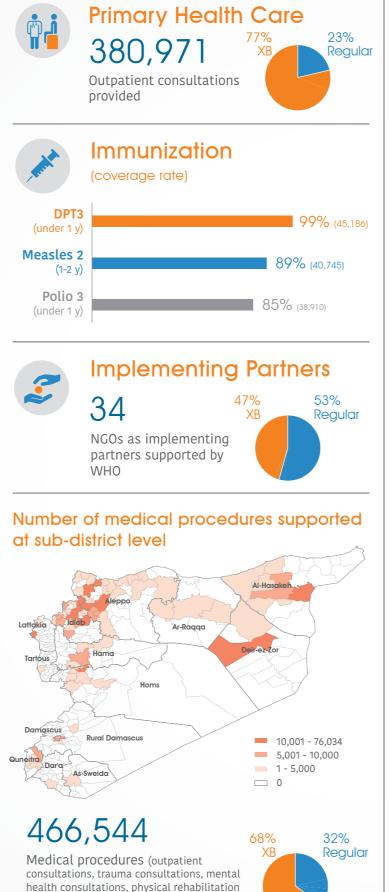
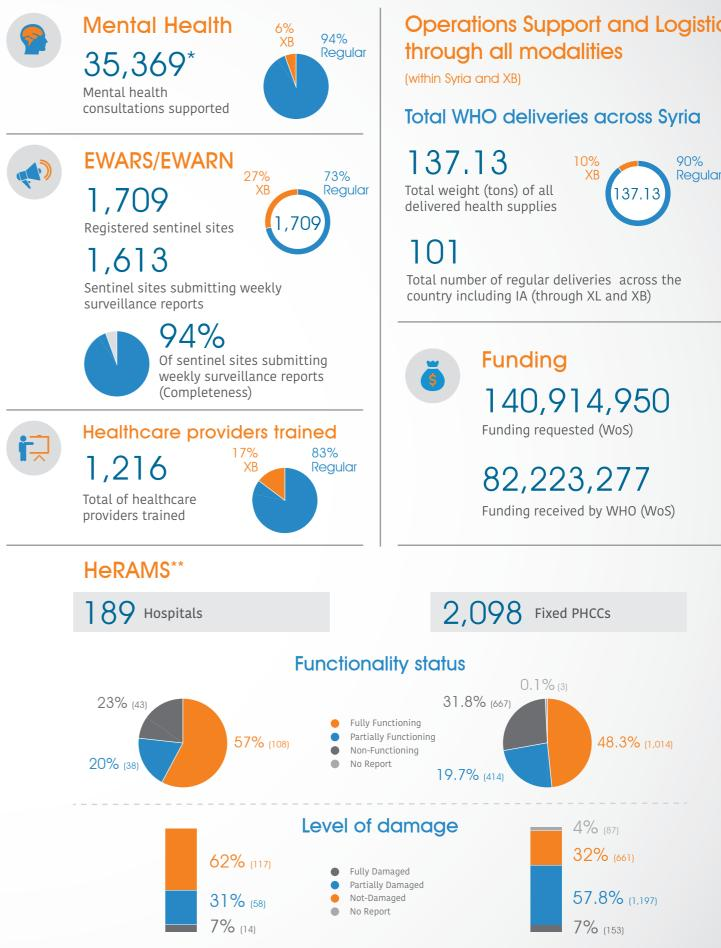


WHO SUMMARY OF KEY INDICATORS - WHOLE OF SYRIA









* Data from Damascus hub is for NGOs and public facilities ** HeRAMS data is based on Q2 2019

The boundaries and names shown and the designations used on this map do not imply the expression of any opinion whatsoever on the part of the World Health Organization concerning the legal status of any country, territory, city or area or of its authorities, or concerning the delimitation of its frontiers or boundaries. Dotted and dashed lines on maps represent approximate border lines for which there may not yet be full agreement.

sessions, vaginal deliveries, caesarian

sections, cases referred for treatment)

Data source: WHO programs, 4Ws Map production: Health Information Management Unit, Country office, Syrian Arab Republic

World Health Organization © WHO 2019. All rights reserved.

Operations Support and Logistic

