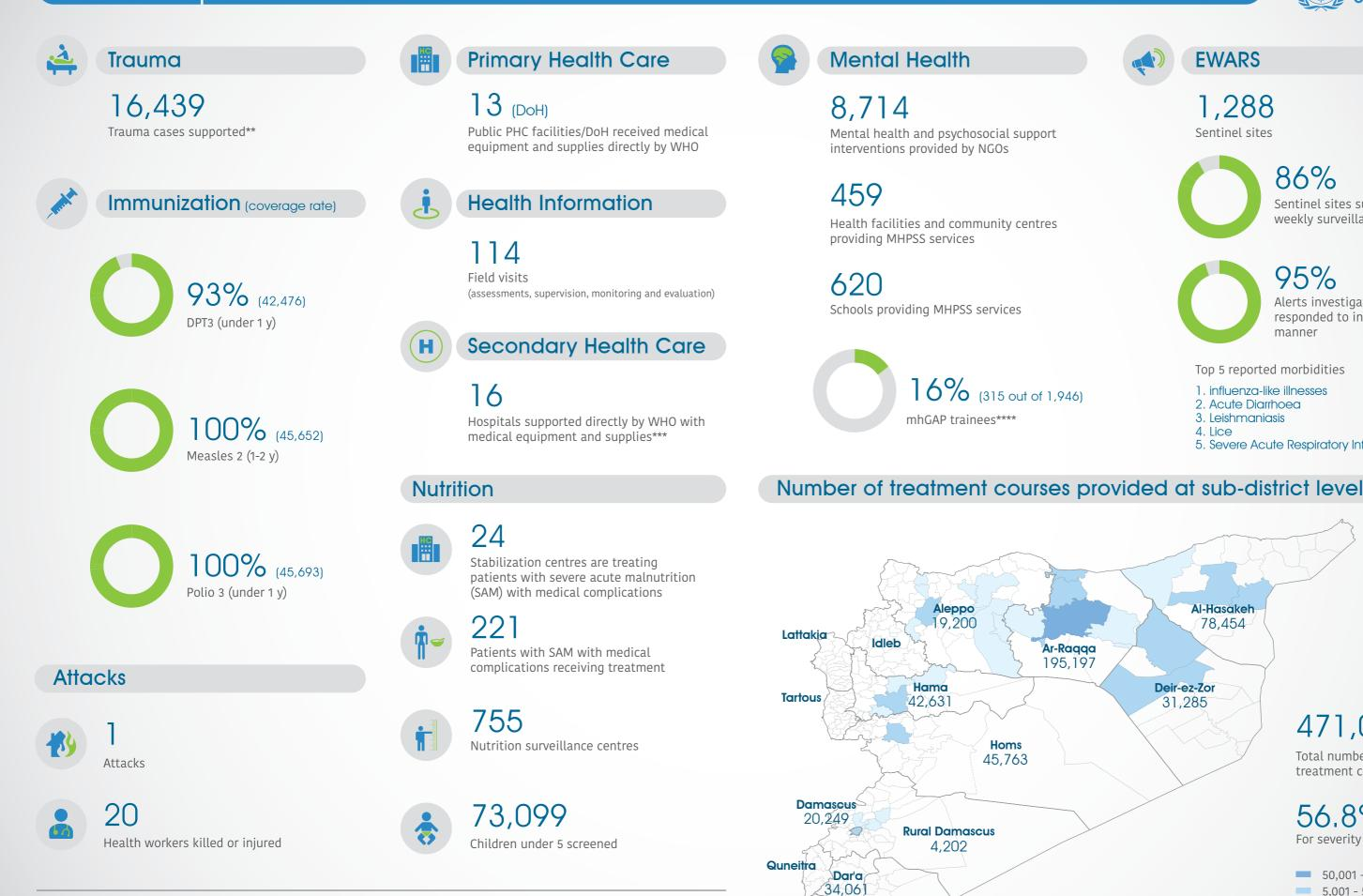
WHO SYRIA WHO SUMMARY OF KEY INDICATORS - SYRIA*



* The data in this infographic are for WHO's hub in Damascus only

** Based on public hospital received support from WHO

*** Other undefined hospitals are supported indirectly throughout MoH and MoHE at central level

**** Percentage of mhGAP previously-trained health professionals, 2014 till now, who received follow-up and/or on-the-job trainings

***** Data source: Severity scale December 2018

As-Sweida







EWARS

1,288 Sentinel sites



86%

Sentinel sites submitting weekly surveillance reports

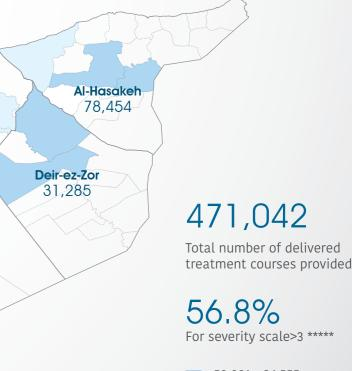


95%

Alerts investigated and responded to in a timely manner

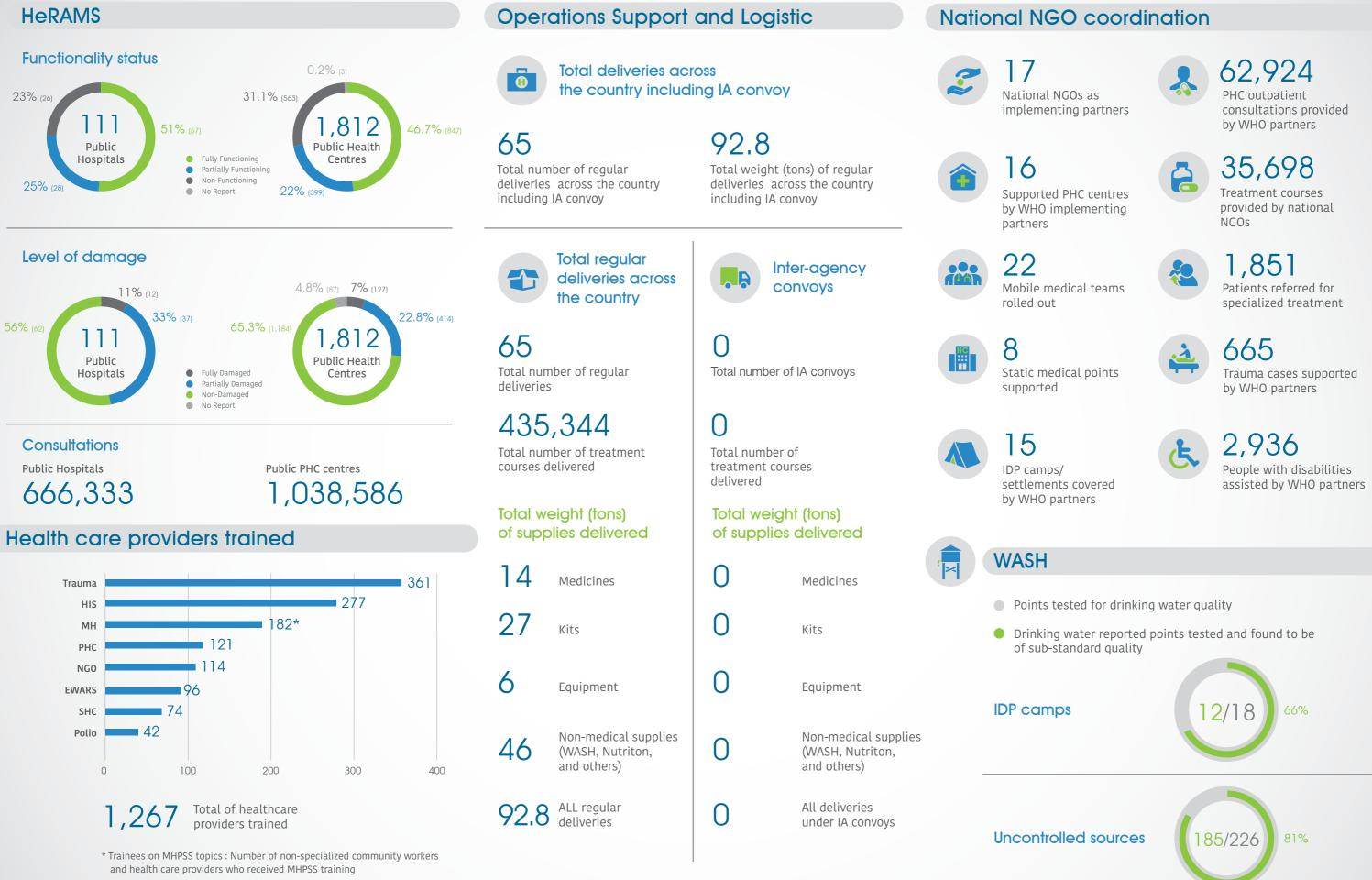
Top 5 reported morbidities

- 1. influenza-like illnesses
- 2. Acute Diarrhoea
- 3. Leishmaniasis
- 4. Lice
- 5. Severe Acute Respiratory Infection



50,001 - 84,555 5,001 - 50,000 1 - 5,000 □ 0

Page 1 of 2



The boundaries and names shown and the designations used on this map do not imply the expression of any opinion whatsoever on the part of the World Health Organization concerning the legal status of any country, territory, city or area or of its authorities, or concerning the delimitation of its frontiers or boundaries. Dotted and dashed lines on maps represent approximate border lines for which there may not yet be full agreement.

Data source: WHO programs, 4Ws Map production: Health Information Management Unit, Country office, Syrian Arab Republic

World Health Organization © WHO 2019. All rights reserved.