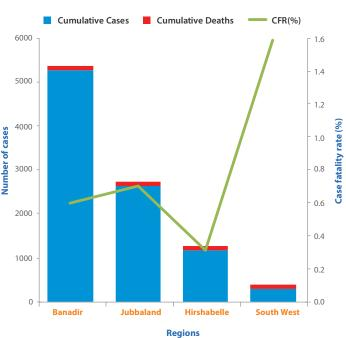
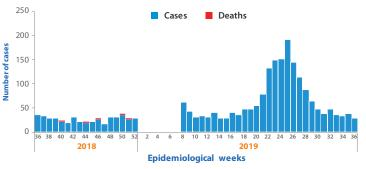


Highlights

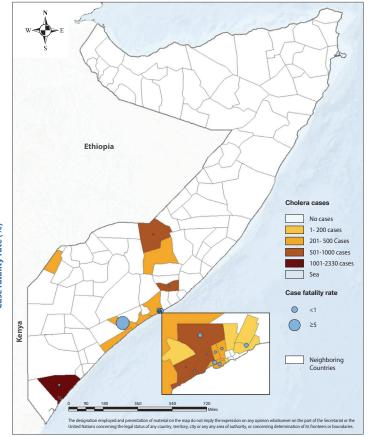
- During week 36,a total of 29 new cases and no deaths were reported from 9 districts of Banadir region and no cholera cases were reported from other regions
- Since December 2017, a total of 8,680 cumulative cases including 46 deaths (CFR 0.5%) were reported from 3 states of Somalia (Hirshabelle, Jubbaland and South West state) and Banadir region
- Since December 2017 a cumulative attack rate of 199 person per 100,000 population was reported with Kismayo (Jubbaland) and Daynile (Banadir) the most affected.
- The overall case Fatality Rate (CFR 0.5%) was reported with Daynile,Waberi, Karan and Kurtunwarey exceeding the WHO's threshold of <1% for emergency settings
- Of the 806 stool samples tested since December 2017, a total of 160 samples were tested positive for *Vibrio cholera* serotype.



Trends of suspected cholera cases and deaths in Somalia from week 36/2018 to week 36/2019



Distribution of cholera cases from December 2017 to week 36/2019



Summary statistics

29 new cases of Cholera were reported during week
36, of which 17 (58.06%) are children below 5 years

8,680 cumulative cases were reported since December
2017 of which 5,251 are children below 5 years
4,170 cases were amongst females

8,680 Cumulative **46** deaths were reported since December 2017

Suspected cholera cases, deaths, case fatality rates and attack rates by district (December 2017 to September 08 2019)

State/region	Districts	Cumulative cases	Population	Cumulative Deaths	CFR (%)	Attack Rate
Banadir	Abdilaziz	16	47,332	0	0	34
	Bondere	19	109,840	0	0	17
	Darkenley	761	163,855	1	0.1	464
	Daynile	865	93,977	11	1.3	920
	HamarJabja	251	95,296	2	0.8	263
	HamarWeine	66	100,088	0	0	66
	Hawlwadag	196	118,585	1	0.5	165
	Heliwaa	44	131,341	0	0	34
	Hodan	1053	251,045	2	0.2	419
	Kahda	69	112,130	0	0	62
	Karaan	86	253,106	1	1.2	34
	Madina	909	173,573	3	0.3	524
	Shangani	17	43,775	0	0	39
	Shibis	16	172,842	0	0	9
	Waberi	169	100,540	2	1.2	168
	Warta nabada	208	128,159	1	0.5	162
	Yaqshid	94	314,160	0	0	30
Hirshabelle	Beletweyne	522	222,251	1	0.2	235
	Bulo barde	43	95,403	0	0	45
	Jowhar	558	291,189	2	0.4	192
Jubaland	Belet hawa	94	108,876	0	0	86
	Kismayo	2,330	139,585	15	0.6	1669
South West	Afgoye	153	263,633	0	0	58
	Brava	14	111,433	0	0	13
	Kurtunwarey	31	211,924	4	12.9	15
	Merka	96	511,031	0	0	19
Total		8,680	4,364,969	46	0.5	199

Case fatality rate >1% has been highlighted as red * Banadir is not classified as a state

Published by World Health Organization (WHO), Country Office, Mogadishu, Somalia

For Correspondence: Tel: +252616695096; Email address: emacosomwr@who.int; URL: http://www.emro.who.int/countries/som/index.html

Cholera cases of by region of Somalia, Dec 2017 to Oct 2019