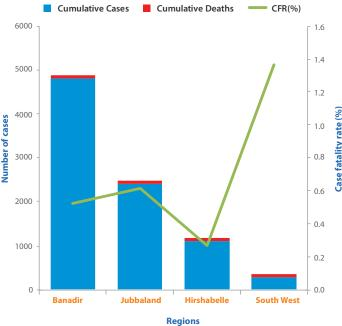


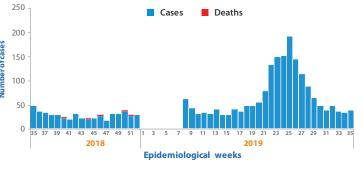
Highlights

- During week35, a total of 38 new cases and no deaths were reported from 10 districts of Banadir region. No cholera cases were reported from other regions
- Since December 2017, a total of 8651 cumulative cases including 46 deaths (CFR 0.5%) were reported from 3 states of Somalia (Hirshabelle, Jubbaland and South West state) and Banadir region
- Since December 2017 a cumulative attack rate of 198 person per 100,000 population was reported with Kismayo (Jubbaland) and Daynile (Banadir) the most affected.
- The overall Case Fatality Rate (CFR 0.5%) was reported with Daynile,Waberi, Karan and Kurtunwarey exceeding the WHO's threshold of <1% for emergency settings
- Of the 800 stool samples tested since December 2017, a total of 157 samples were tested positive for *Vibrio cholerae* serotype.
- Culture and sensitivity studies conducted show that the *Vibrio Cholerae*, serogroup O1,Serotype Ogawa in Somalia is sensitive to choleramphenical and tetracycline but resistant to Ampicillin and Nalidixic acid

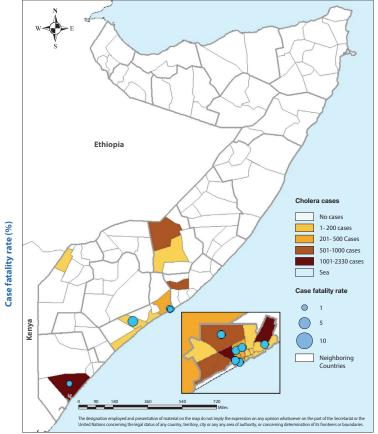


Cholera cases of by region of Somalia, Dec 2017 to Sep 2019





Distribution of cholera cases from December 2017 to week 35/2019



Summary statistics

38 new cases of Cholera were reported during week
35, of which 16 (41.10%) are children below 5 years

8,651 cumulative cases were reported since December
2017 of which 5,244 are children below 5 years
4,155 cases were amongst females

8,651 Cumulative **46** deaths were reported since December 2017

Suspected cholera cases, deaths, case fatality rates and attack rates by district (December 2017 to September 01 2019)

State/region	Districts	Cumulative cases	Population	Cumulative Deaths	CFR (%)	Attack Rate
Banadir	Abdilaziz	16	47,332	0	0	34
	Bondere	19	109,840	0	0	17
	Darkenley	759	163,855	1	0.1	463
	Daynile	859	93,977	11	1.3	914
	HamarJabja	251	95,296	2	0.8	263
	HamarWeine	66	100,088	0	0	66
	Hawlwadag	194	118,585	1	0.5	164
	Heliwaa	43	131,341	0	0	33
	Hodan	1049	251,045	2	0.2	418
	Kahda	69	112,130	0	0	62
	Karaan	86	253,106	1	1.2	34
	Madina	899	173,573	3	0.3	518
	Shangani	17	43,775	0	0	39
	Shibis	16	172,842	0	0	9
	Waberi	168	100,540	2	1.2	167
	Warta nabada	207	128,159	1	0.5	162
	Yaqshid	92	314,160	0	0	29
Hirshabelle	Beletweyne	522	222,251	1	0.2	235
	Bulo barde	43	95,403	0	0	45
	Jowhar	558	291,189	2	0.4	192
Jubaland	Belet hawa	94	108,876	0	0	86
	Kismayo	2,330	139,585	15	0.6	1669
South West	Afgoye	153	263,633	0	0	58
	Brava	14	111,433	0	0	13
	Kurtunwarey	31	211,924	4	12.9	15
	Merka	96	511,031	0	0	19
Total		8,651	4,364,969	46	0.5	198

Case fatality rate >1% has been highlighted as red * Banadir is not classified as a state

Published by World Health Organization (WHO), Country Office, Mogadishu, Somalia

For Correspondence: Tel: +252616695096; Email address: emacosomwr@who.int; URL: http://www.emro.who.int/countries/som/index.html