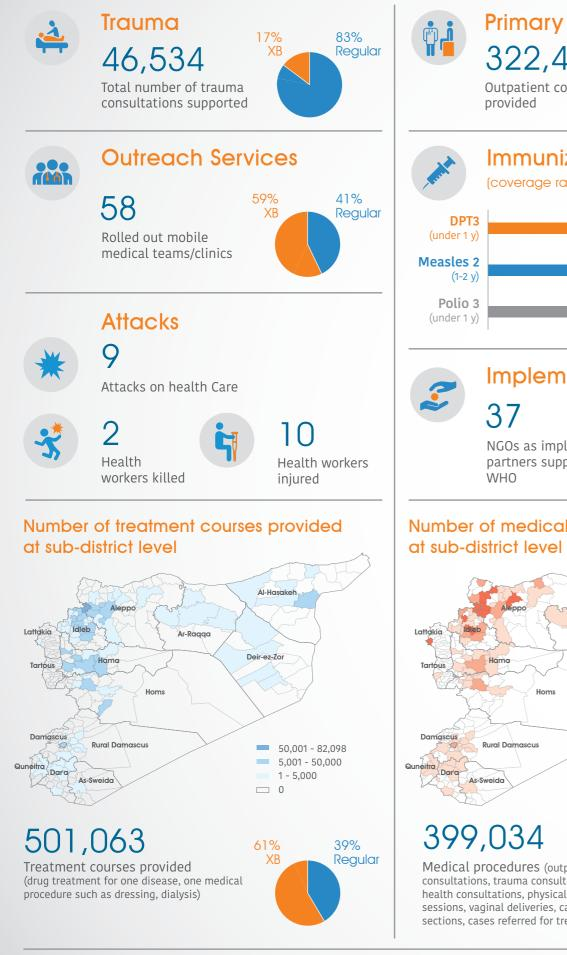
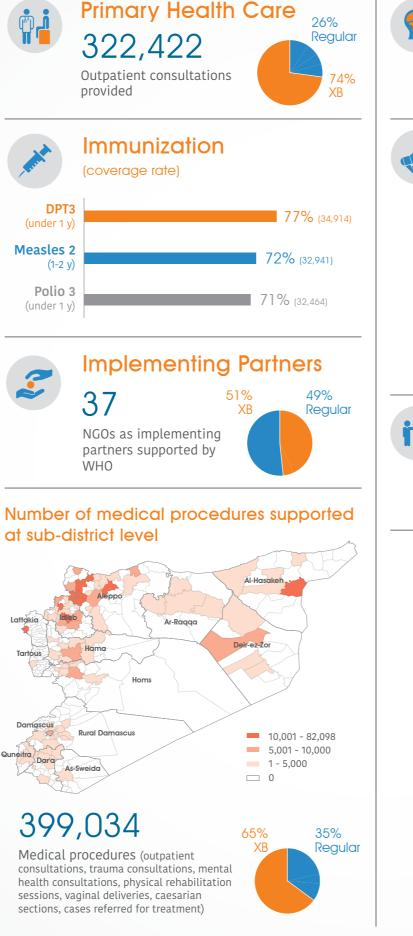
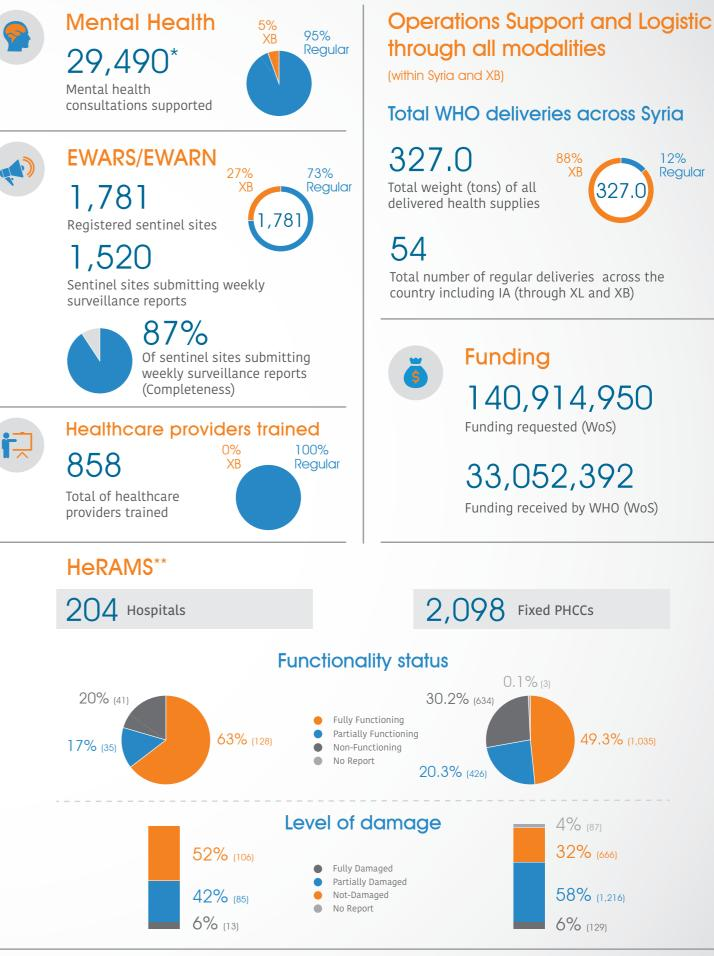


## WHO SUMMARY OF KEY INDICATORS - WHOLE OF SYRIA







The boundaries and names shown and the designations used on this map do not imply the expression of any opinion whatsoever on the part of the World Health Organization concerning the legal status of any country, territory, city or area or of its authorities, or concerning the delimitation of its frontiers or boundaries. Dotted and dashed lines on maps represent approximate border lines for which there may not yet be full agreement.

\*\* HeRAMS data is based on Q2 2019

\* Data from Damascus hub is for NGOs and public facilities

Data source: WHO programs, 4Ws Map production: Health Information Management Unit, Country office, Syrian Arab Republic

World Health Organization © WHO 2019. All rights reserved.

