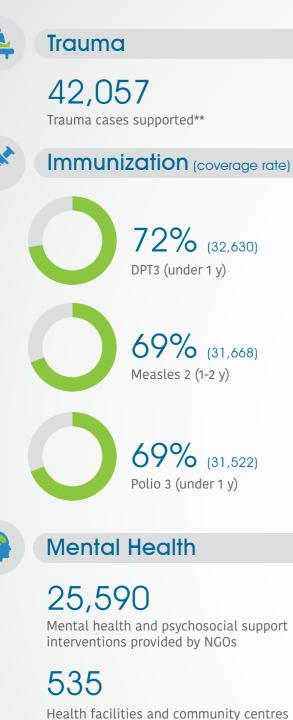
WHO SYRIA WHO SUMMARY OF KEY INDICATORS - SYRIA*



providing MHPSS services

Attacks



Health workers killed or injured

* The data in this infographic are for WHO's hub in Damascus only

** Based on public hospital received support from WHO

*** Other undefined hospitals are supported indirectly throughout MoH and MoHE at central level

Nutrition

25

Stabilization centres are treating patients with severe acute malnutrition (SAM) with medical complications

146 Patients with SAM with medical complications receiving treatment

827 Nutrition surveillance centres

83,175 Children under 5 screened

IMCI (Integrated Management of Childhood Illness):

156 Working health centers in IMCI

34,160 IMCI services

New borne care at home (NCH):

47 Health villages working in NCH

944 Home visits

25 Referred mothers and new born to specialized care

Neonatal resuscitation (NR):

35 Hospitals working in NR

6,529 New born

284 Referred new born to specialized care

Primary Health Care

9 (DoH)

Public PHC facilities/DoH received medical equipment and supplies directly by WHO

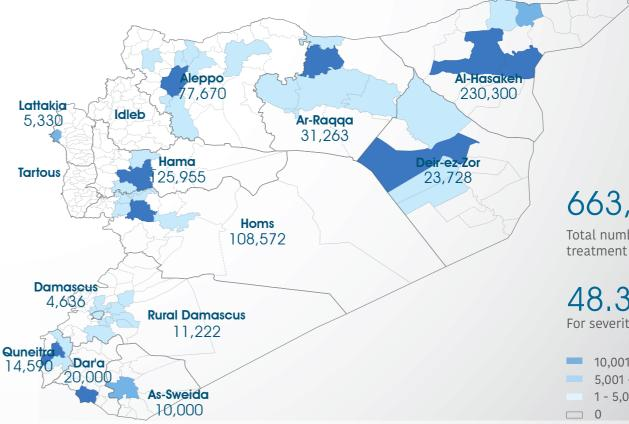


162 Field visits (assessments, supervision, monitoring and evaluation)



29 Hospitals supported directly by WHO with medical equipment and supplies***

Number of treatment courses provided at sub-district level



***** Data source: Severity scale July 2019







EWARS

1,238 Sentinel sites



90%

Sentinel sites submitting weekly surveillance reports



96%

Alerts investigated and responded to in a timely manner

Top 5 reported morbidities

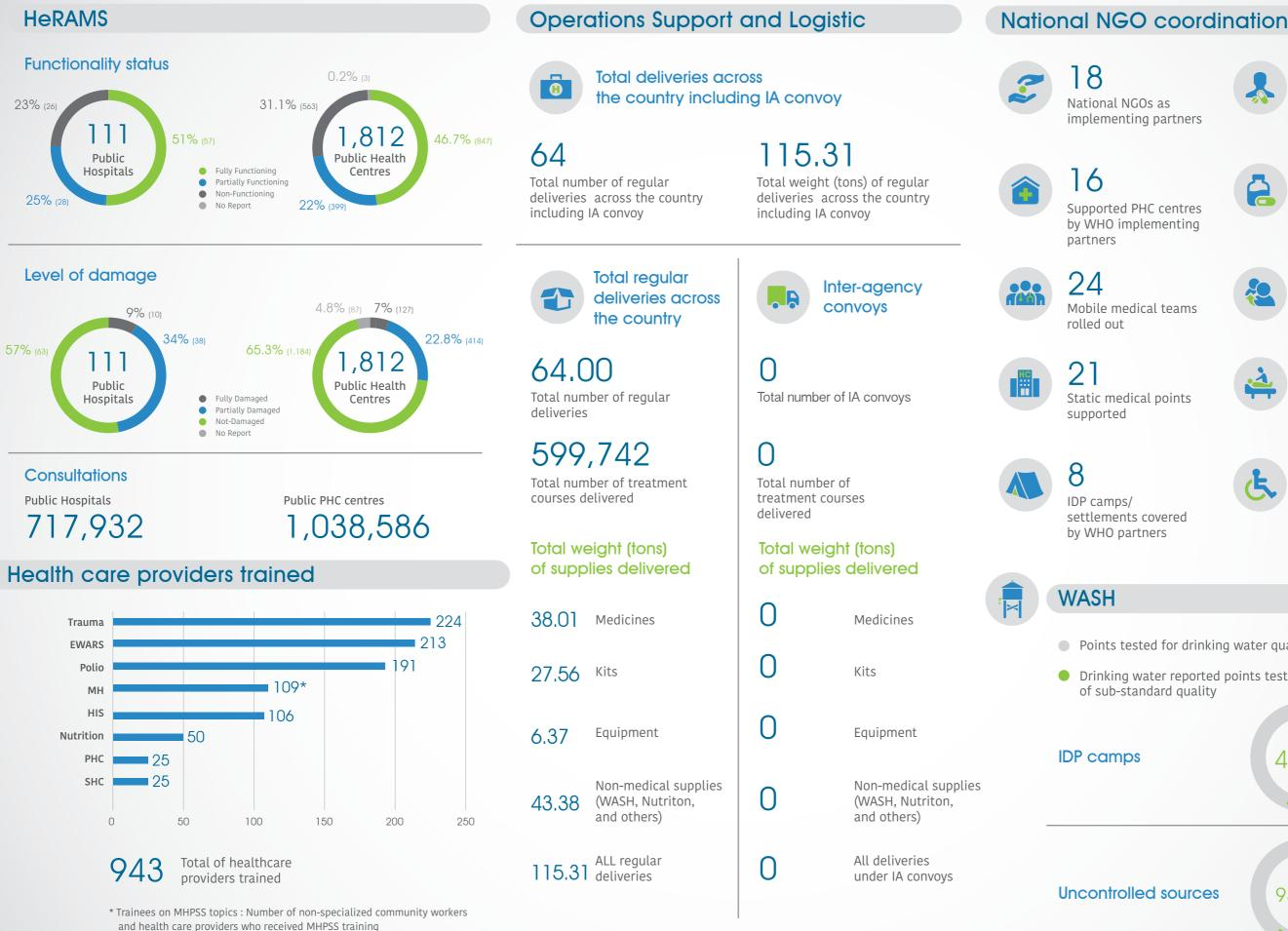
- 1. influenza-like illnesses
- 2. Acute Diarrhoea
- 3. Lice
- 4. Leishmaniasis
- 5. Typhoid

663,266

Total number of delivered treatment courses provided

48.3% For severity scale>3 *****

10,001 - 154,421 5,001 - 10,000 1 - 5,000



The boundaries and names shown and the designations used on this map do not imply the expression of any opinion whatsoever on the part of the World Health Organization concerning the legal status of any country, territory, city or area or of its authorities, or concerning the delimitation of its frontiers or boundaries. Dotted and dashed lines on maps represent approximate border lines for which there may not yet be full agreement.

Data source: WHO programs, 4Ws Map production: Health Information Management Unit, Country office, Syrian Arab Republic

World Health Organization © WHO 2019. All rights reserved.



88,188

PHC outpatient consultations provided by WHO partners

63,524

Treatment courses provided by national NGOs

,182 Patients referred for specialized treatment



268 Trauma cases supported by WHO partners



84

People with disabilities assisted by WHO partners

Points tested for drinking water guality

Drinking water reported points tested and found to be



