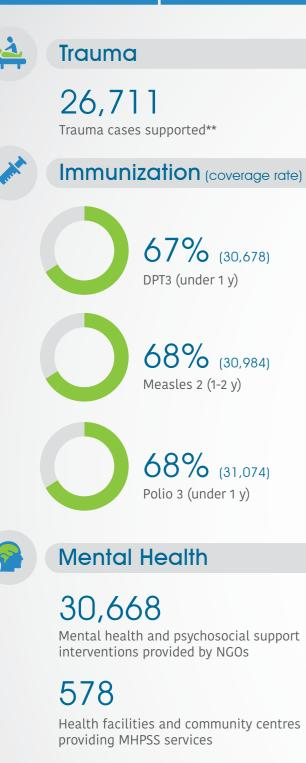
#### WHO SYRIA WHO SUMMARY OF KEY INDICATORS - SYRIA\*



### **Attacks**



Health workers killed or injured

\* The data in this infographic are for WHO's hub in Damascus only

\*\* Based on public hospital received support from WHO

\*\*\* Other undefined hospitals are supported indirectly throughout MoH and MoHE at central level

### **Nutrition**

20

Stabilization centres are treating patients with severe acute malnutrition (SAM) with medical complications

99 Patients with SAM with medical complications receiving treatment

796 Nutrition surveillance centres

117,413 Children under 5 screened

**IMCI** (Integrated Management of Childhood Illness):

156 Working health centers in IMCI

34,160 IMCI services

#### New borne care at home (NCH):

47 Health villages working in NCH

944 Home visits

25 Referred mothers and new born to specialized care

#### Neonatal resuscitation (NR):

35 Hospitals working in NR

6,529 New born

284 Referred new born to specialized care

**Primary Health Care** 

## 8 (DoH)

Public PHC facilities/DoH received medical equipment and supplies directly by WHO



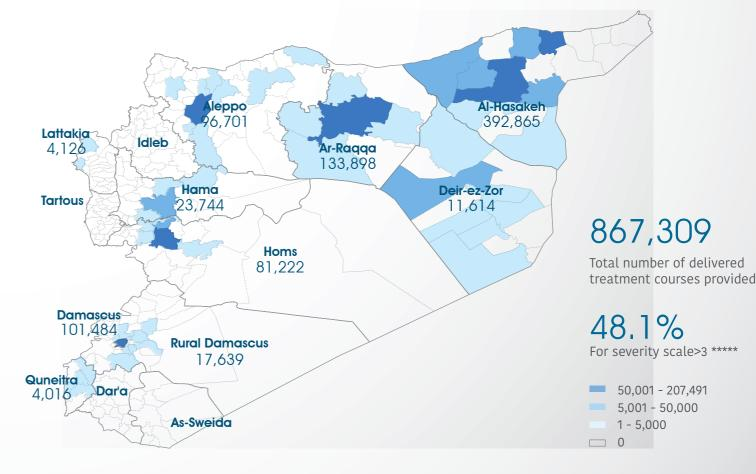
**Health Information** 

170 Field visits (assessments, supervision, monitoring and evaluation)



2 Hospitals supported directly by WHO with medical equipment and supplies\*\*\*

#### Number of treatment courses provided at sub-district level



\*\*\*\*\* Data source: Severity scale July 2019







**EWARS** 

1,224 Sentinel sites



## 91%

Sentinel sites submitting weekly surveillance reports



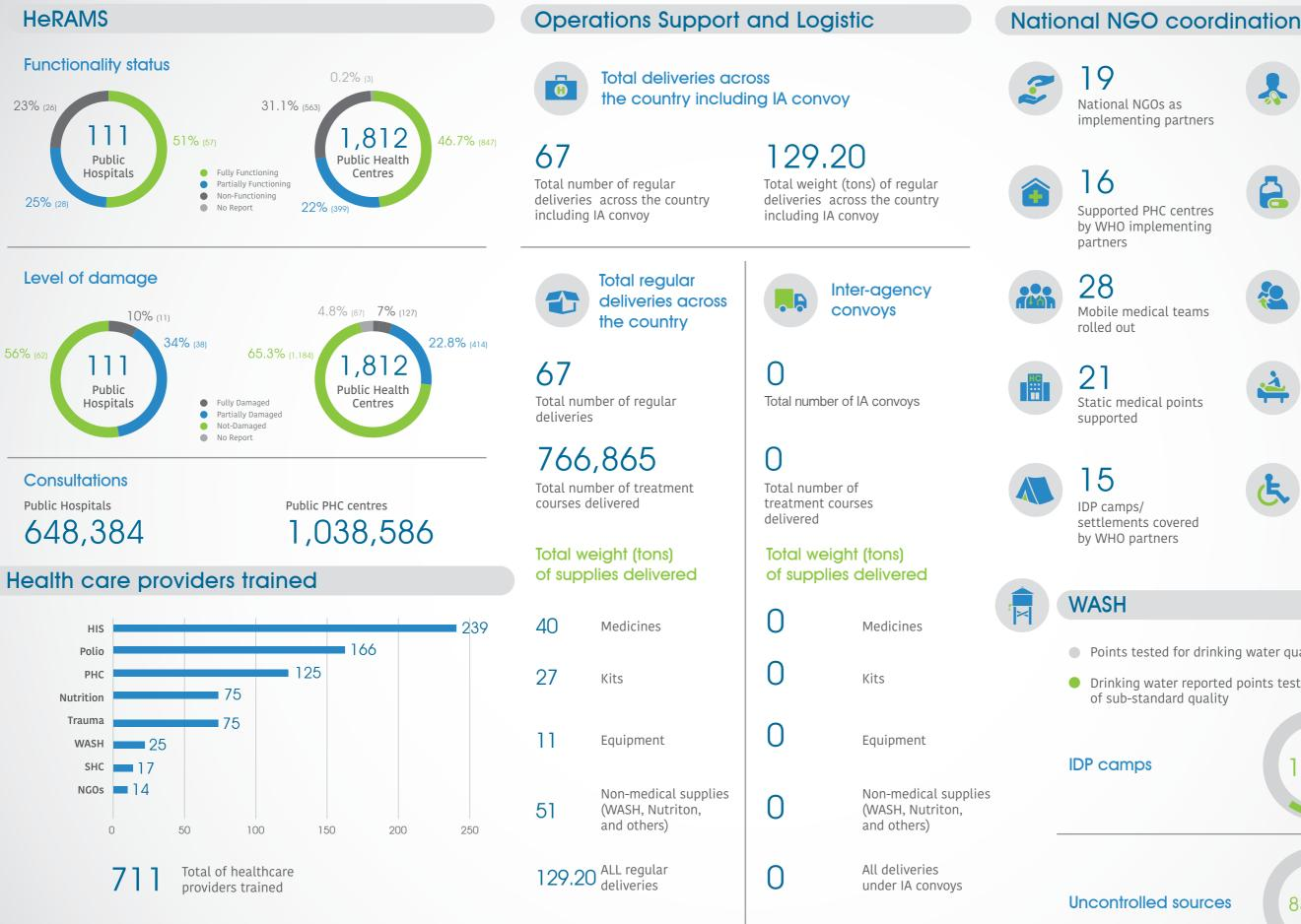
## 83%

Alerts investigated and responded to in a timely manner

Top 5 reported morbidities

- 1. influenza-like illnesses
- 2. Acute Diarrhoea
- 3. Leishmaniasis
- 4. Lice
- 5. Acute Jaundice Syndrome

Page 1 of 2



The boundaries and names shown and the designations used on this map do not imply the expression of any opinion whatsoever on the part of the World Health Organization concerning the legal status of any country, territory, city or area or of its authorities, or concerning the delimitation of its frontiers or boundaries. Dotted and dashed lines on maps represent approximate border lines for which there may not yet be full agreement.

Data source: WHO programs, 4Ws Map production: Health Information Management Unit, Country office, Syrian Arab Republic

World Health Organization © WHO 2019. All rights reserved.

## 132,775

PHC outpatient consultations provided by WHO partners

## 00,444

Treatment courses provided by national NGOs

,666 Patients referred for specialized treatment



550 Trauma cases supported by WHO partners



# 431

People with disabilities assisted by WHO partners

Points tested for drinking water guality

Drinking water reported points tested and found to be



