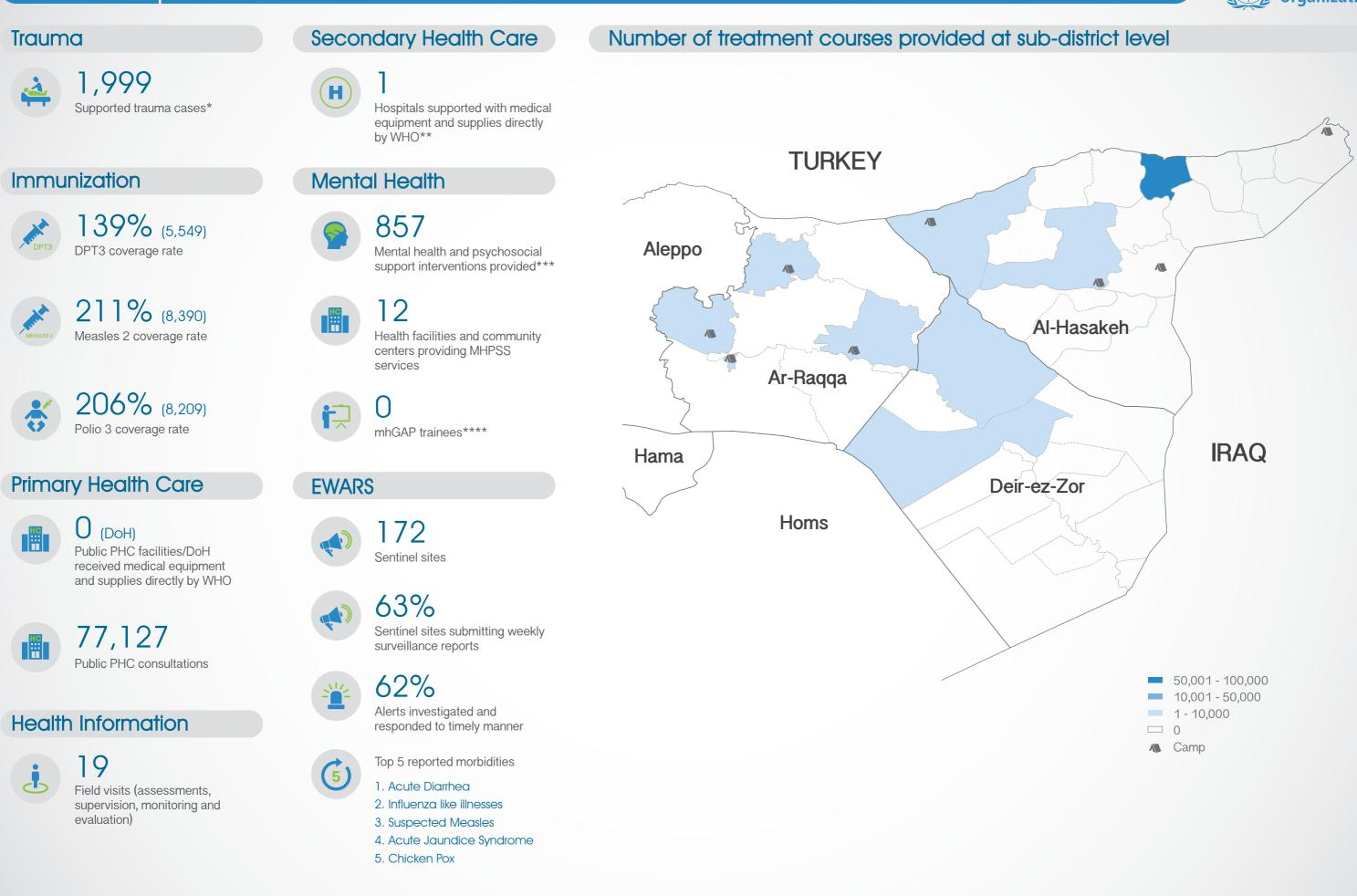
WHO SYRIA WHO SUMMARY OF KEY INDICATORS - NORTH-EAST SYRIA



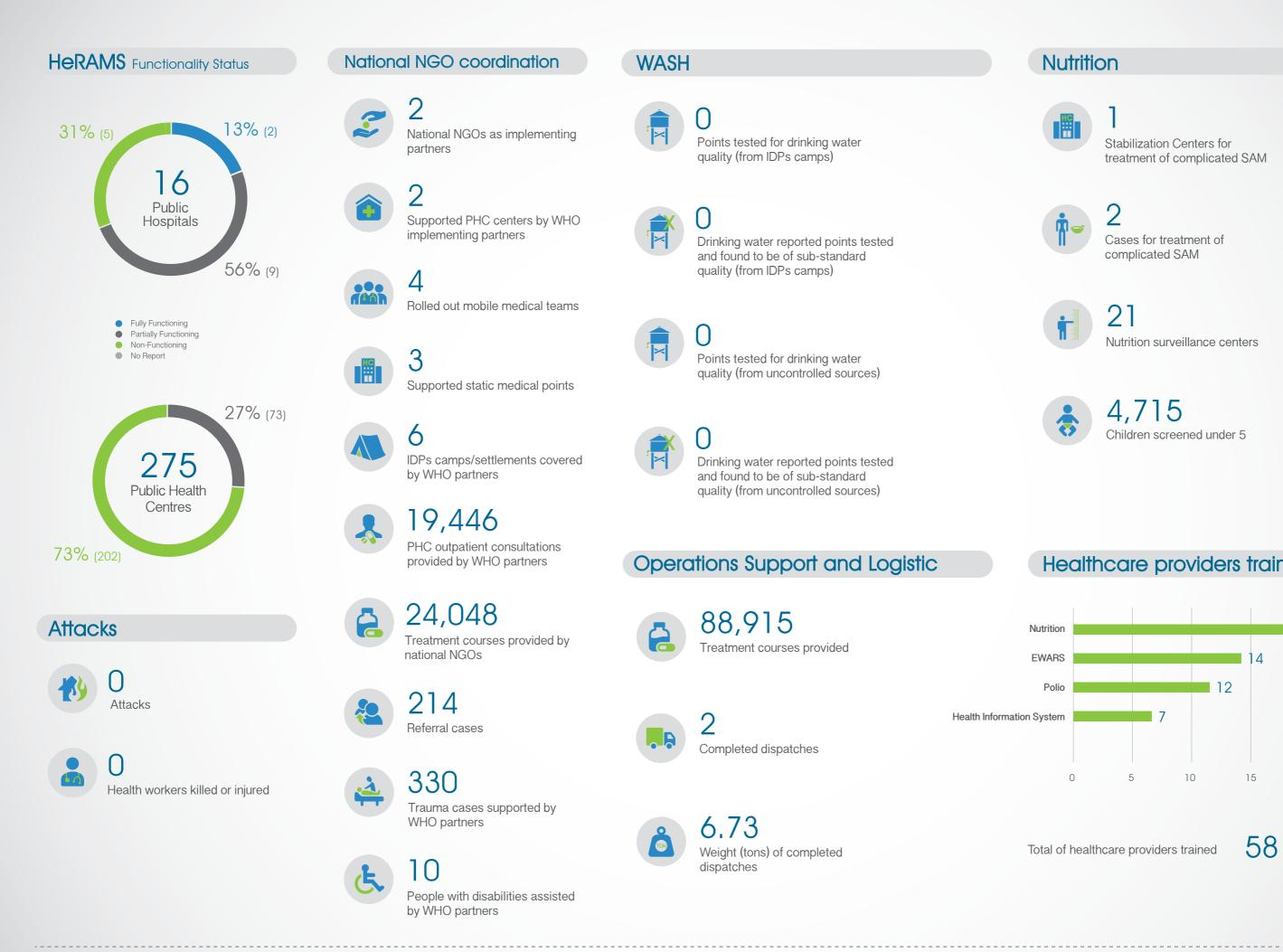
* Based on public hospital received support from WHO

** Other undefined hospitals are supported indirectly throughout MoH and MoHE at central level

*** At health and community facilities and by mobile teams (Monthly basis)







The boundaries and names shown and the designations used on this map do not imply the expression of any opinion whatsoever on the part of the World Health Organization concerning the legal status of any country, territory, city or area or of its authorities, or concerning the delimitation of its frontiers or boundaries. Dotted and dashed lines on maps represent approximate border lines for which there may not yet be full agreement.

Data source: WHO programs, 4Ws Map production: Health Information Management Unit, Country office, Syrian Arab Republic

World Health Organization © WHO 2018. All rights reserved.

Nutrition

EWARS

Polio

Nutrition



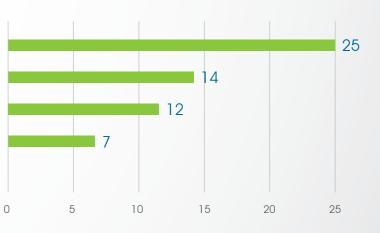
Stabilization Centers for treatment of complicated SAM

2 Cases for treatment of complicated SAM

21 Nutrition surveillance centers

4,715 Children screened under 5

Healthcare providers trained



Total of healthcare providers trained

58