WEEKLY AWD/CHOLERA SITUATION REPORT - SOMALIA

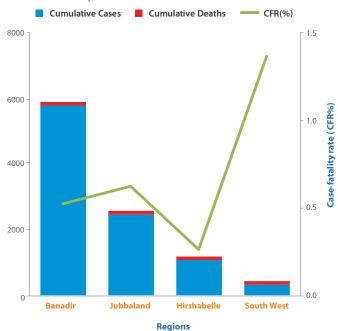
Epidemiological Week 50 (9-15 December, 2019)



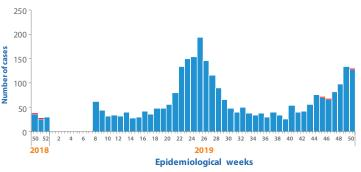
Highlights

- During week 50, a total of 126 new cases of cholera and two deaths were reported from 11 districts of Banadir region. No case was reported from other areas
- Since December 2017, a total of 9613 cumulative cases, including 50 deaths (CFR 0.5%), were reported from 3 states of Somalia (Hirshabelle, Jubbaland and South West state) and Banadir region
- Since December 2017 a cumulative attack rate of 218 cases per 100 000 population was reported with Kismayo (Jubbaland) and Daynile (Banadir) being the most affected districts
- Though the overall case-fatality rate (CFR) was 0.5%, higher rates were observed in Abdilaziz, Daynile, Waberi, Karan and Kurtunwarey districts exceeding the WHO's threshold of <1% case fatality rate
- Of the 922 stool samples tested for culture since December 2017, 207 samples were tested positive for Vibrio cholerae serotype Ogawa
- Culture and sensitivity tests performed at the central public health laboratory in Mogadishu, show that the Vibrio cholerae, O1, serotype Ogawa is sensitive to chloramphenicol and tetracycline but resistant to ampicillin and nalidixic acid

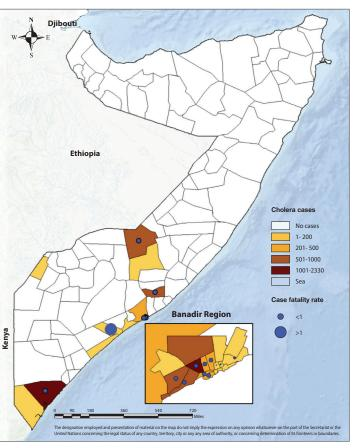




Trends of cholera cases in Somalia from December 2018 to 15 December 2019



Distribution of cholera cases from December 2017 to week 50/2019



Summary statistics



126 new cases of cholera were reported during week 50, of which 82 (65%) were children under 5 years of age



9 613 cumulative cases including 50 deaths were reported since December 2017 of which 5 849 (60.8%) were children under 5 years of age and 4 649 (48.4%) cases were in females



2 726 cumulative cases of cholera and 4 death were reported in 2019

Suspected cholera cases, attack rate, deaths and case fatality rate by district (December 2017 to 15 December 2019)

State/region	Districts	Cumulative	Population	Cumulative	CFR (%)	Attack
		cases		Deaths		Rate
Banadir	Abdilaziz	19	47 332	1	0.0	40
	Bondere	26	109 840	0	0.0	24
	Darkenley	861	163 855	1	0.1	525
	Daynile	1 065	93 977	11	1.2	1 133
	HamarJabja	323	95 296	2	0.8	339
	HamarWeine	69	100 088	0	0.0	69
	Hawlwadag	219	118 585	1	0.5	185
	Heliwaa	47	131 341	0	0.0	36
	Hodan	1228	251 045	2	0.2	489
	Kahda	107	112 130	0	0.0	95
	Karaan	94	253 106	1	1.2	37
	Madina	1115	173 573	4	0.3	642
	Shangani	19	43 775	0	0.0	43
	Shibis	18	172 842	0	0.0	10
	Waberi	204	100 540	2	1.1	203
	Warta nabada	224	128 159	1	0.5	175
	Yaqshid	104	314 160	0	0.0	33
Hirshabelle	Beletweyne	522	222 251	1	0.2	235
	Bulo barde	43	95 403	0	0.0	45
	Jowhar	558	291 189	2	0.4	192
Jubaland	Belet hawa	94	108 876	0	0.0	86
	Kismayo	2330	139 585	15	0.6	1669
	Badhadhe	30	45 956	0	0.0	65
South West	Afgoye	153	263 633	0	0.0	58
	Brava	14	111 433	0	0.0	13
	Kurtunwarey	31	211 924	4	12.9	15
	Merka	96	511 031	0	0.0	19
Total		9 613	4 410 925	48	0.5	218

^{*} Case fatality rate > 1% has been highlighted as red * Banadir is not classified as a state